APPENDIX C

DETAILS OF AFFECTED PROPERTIES AND MAPS

December 2018 Appendices

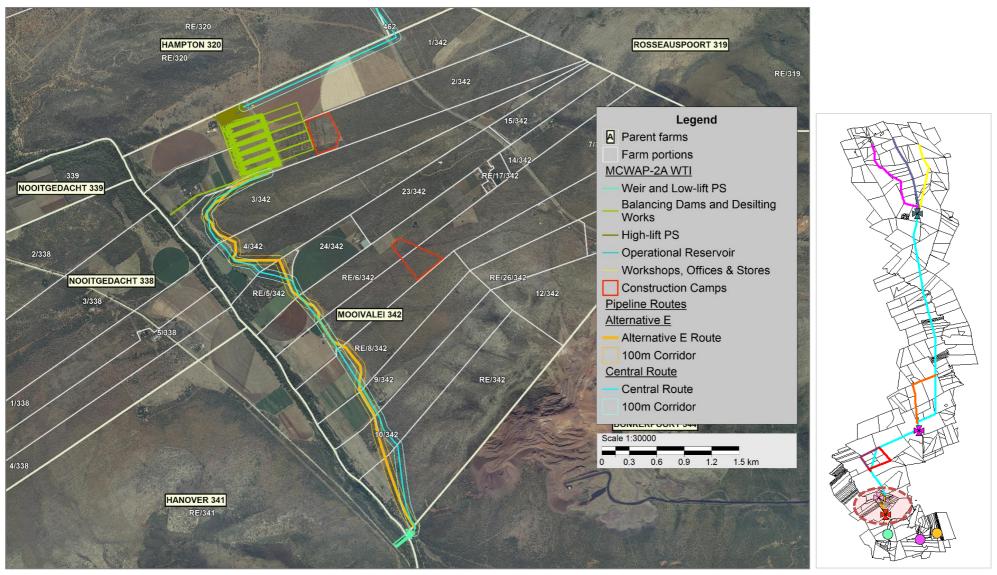


Figure C1: Map 1 of properties that are directly affected by and adjacent to the proposed development (Based on 2017 cadastral information)

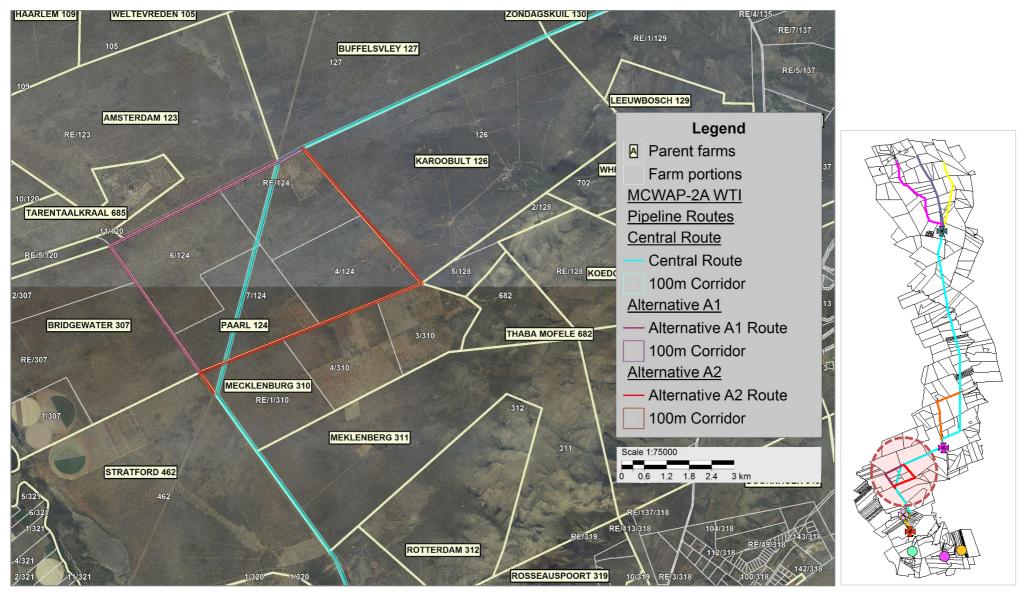


Figure C2: Map 2 of properties that are directly affected by and adjacent to the proposed development

(Based on 2017 cadastral information)

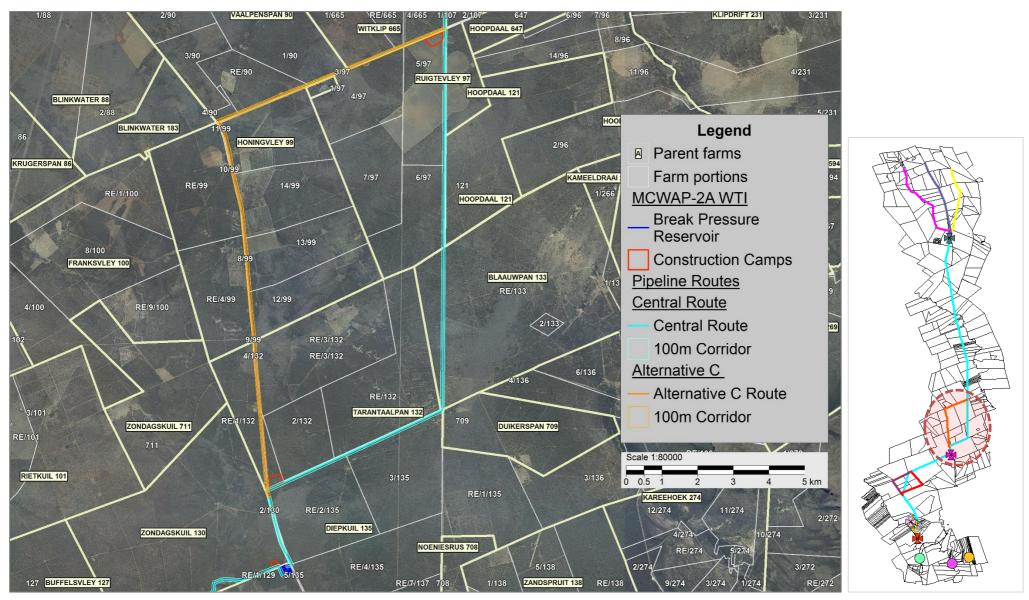


Figure C3: Map 3 of properties that are directly affected by and adjacent to the proposed development

(Based on 2017 cadastral information)

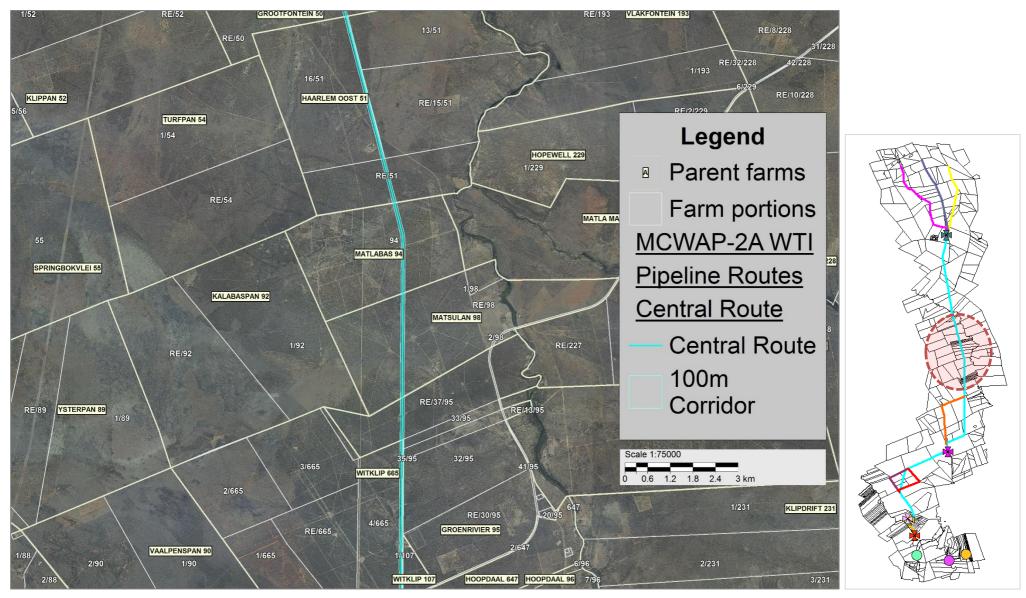


Figure C4: Map 4 of properties that are directly affected by and adjacent to the proposed development

(Based on 2017 cadastral information)

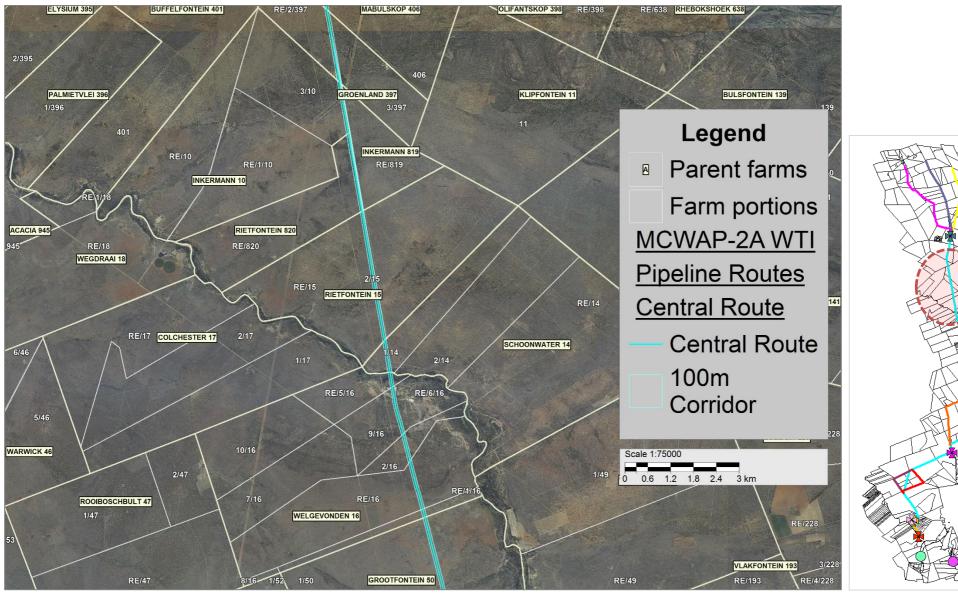


Figure C5: Map 5 of properties that are directly affected by and adjacent to the proposed development (Based on 2017 cadastral information)

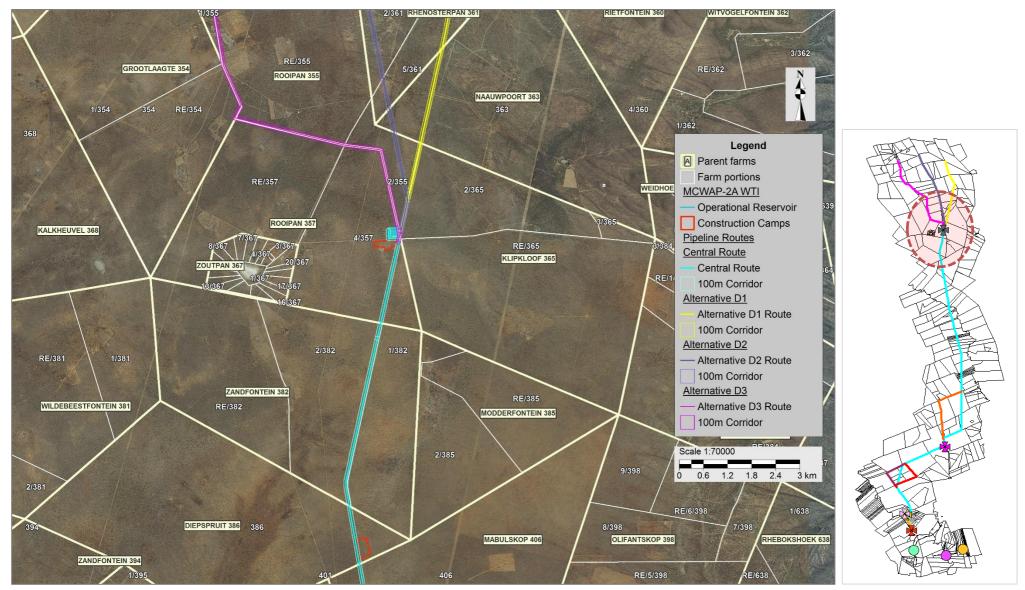


Figure C6: Map 6 of properties that are directly affected by and adjacent to the proposed development (Based on 2017 cadastral information)

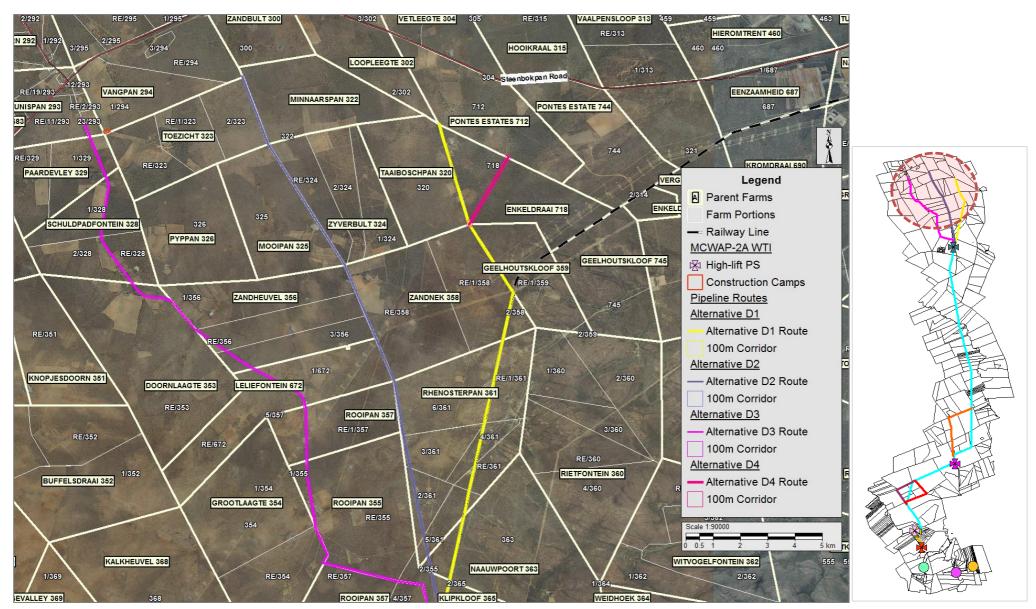


Figure C7: Map 7 of properties that are directly affected by and adjacent to the proposed development

(Based on 2017 cadastral information)

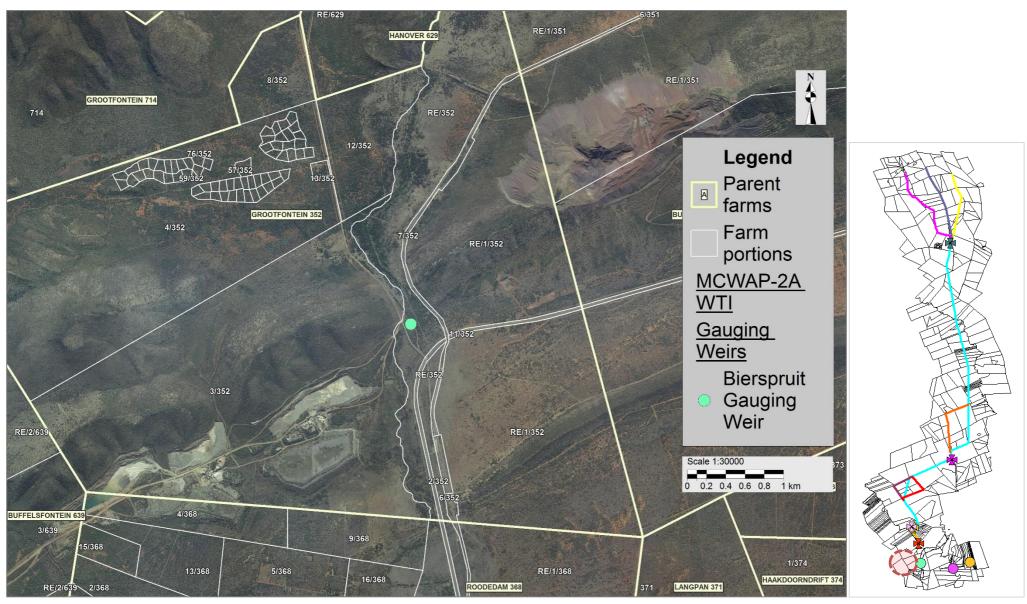


Figure C8: Map of properties that are directly affected by and adjacent to the Bierspruit Gauging Weir (Based on 2017 cadastral information)

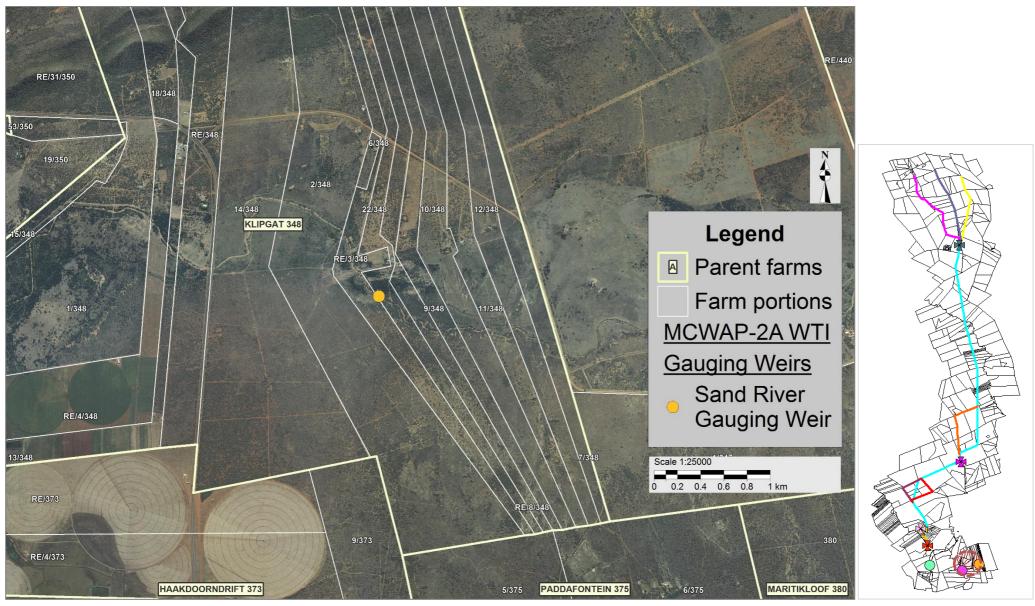


Figure C9: Map of properties that are directly affected by and adjacent to the Sand River Gauging Weir (Based on 2017 cadastral information)

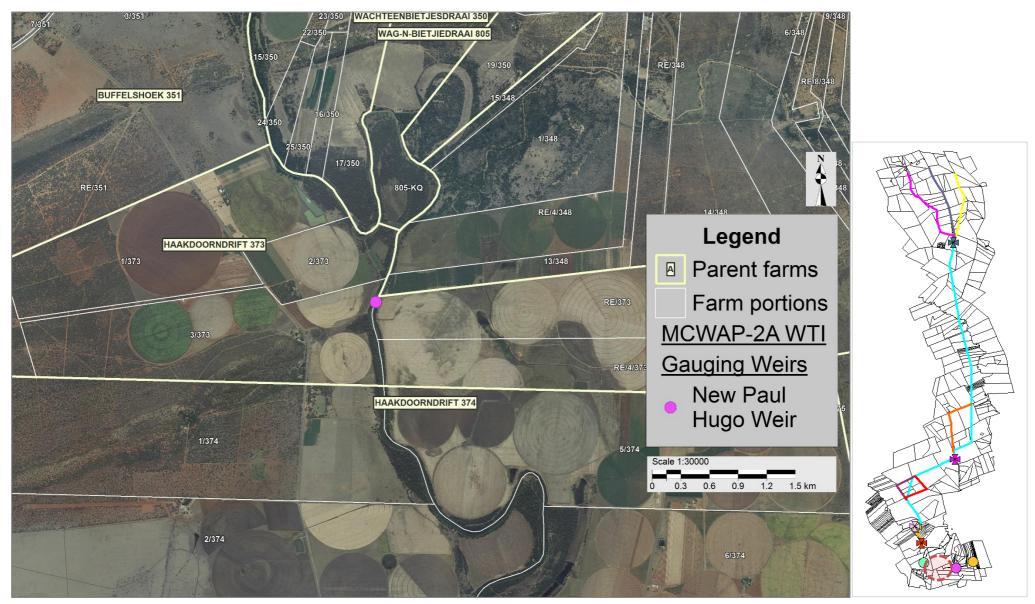


Figure C10: Map of properties that are directly affected by and adjacent to the new Paul Hugo Gauging Weir (Based on 2017 cadastral information)